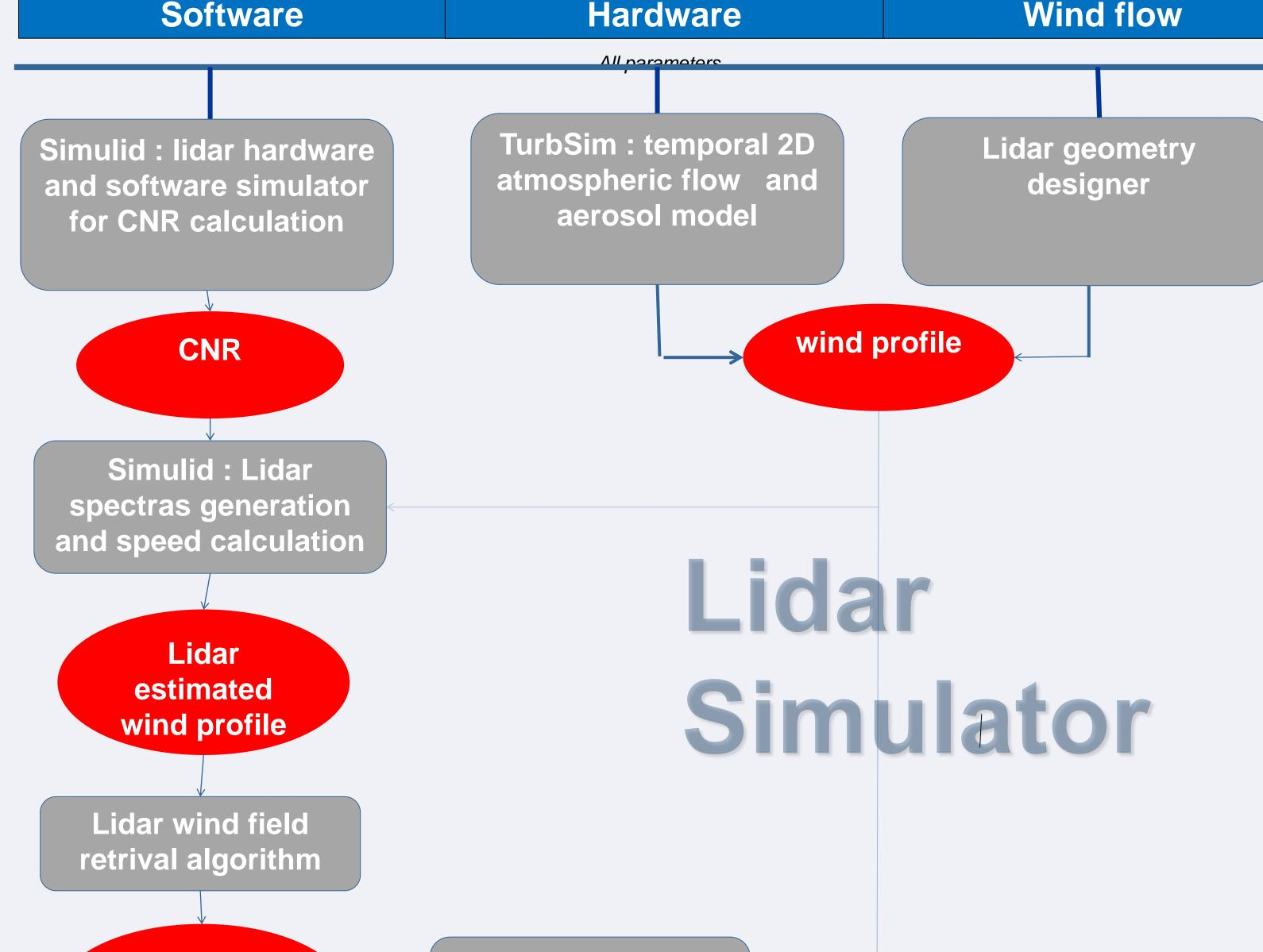


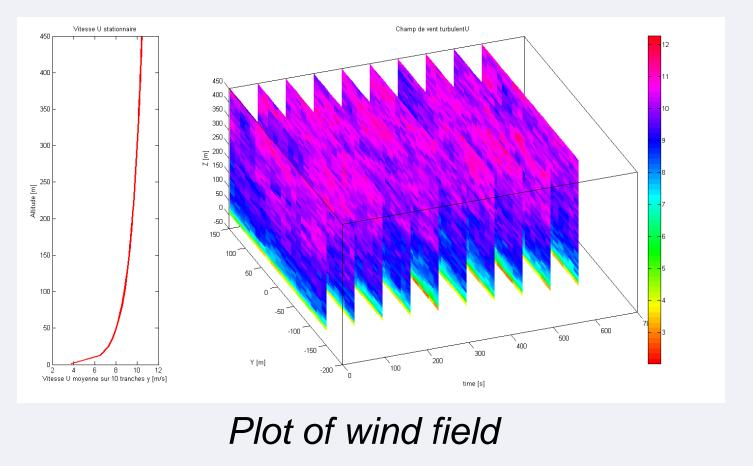
Abstract/Objectives

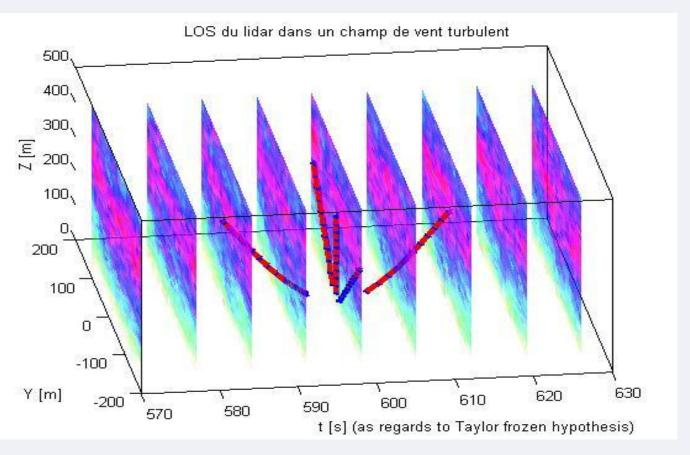
Simulation is of first interest to improve existing lidar and to develop new concept of measurement based on lidar technology. Nowadays challenges are numerous for lidar : accuracy of measurement compare to frequency of acquisition, range of measurement, meteorological condition for good measurement, autonomy and transportability of lidar casing. Besides, there is also many challenges for tomorrow : measuring turbulence, measurement in highly complex field, during storm, providing new proper characteristic of wind field adapted to different topics... In order to face those challenges, several new lidar architecture from hardware to software can be drawn and must be tested in different atmospheric condition. Lidar simulator permits to simulate wind flow with a large bench of different characteristic and to simulate measurement of wind by a coherent lidar system with a large bench of hardware and software settings. Lidar simulator architecture is presented, then wind profile generation, carrier to noise ratio (CNR) modelisation and reconstruction are presented then some results are given.

Lidar simulator architecture	Interface display
User chooses lidar settings	Lidar simulator plots the mean wind field and the turbulent field. It also plot the LOS

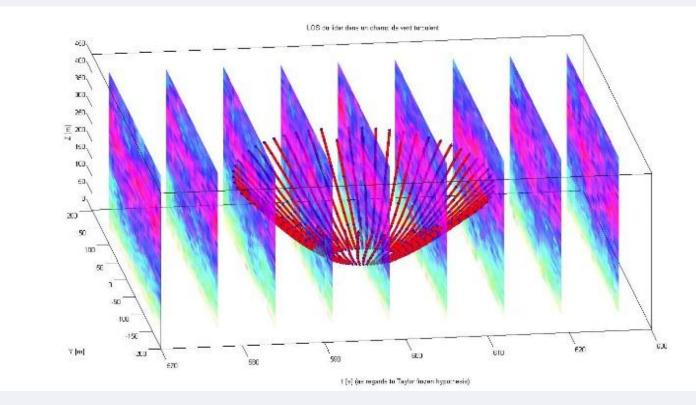


of the Lidar in the wind field. User can visualize the field in which the Lidar is measuring and therefore have a better understanding of atmospheric condition.

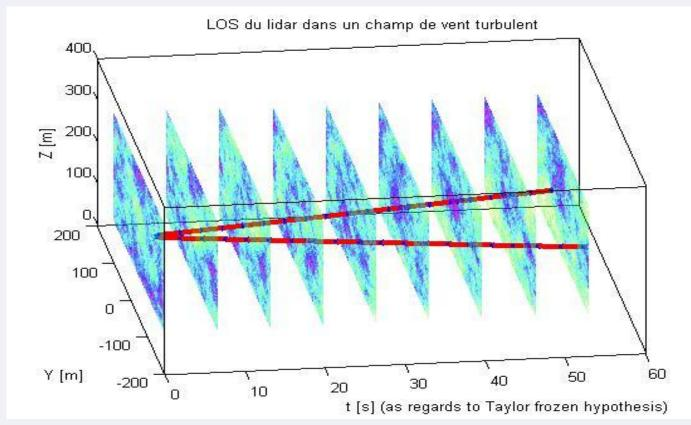




LOS for DBS lidar



LOS for scanning lidar



LOS for nacelle mounted Lidar

Results display

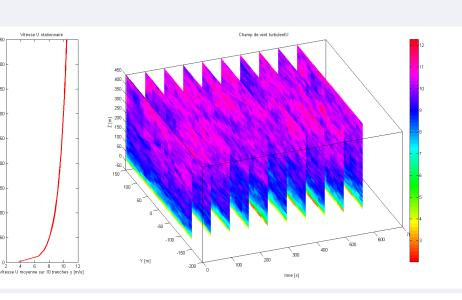
Retrieved wind field Comparison between retrieved data and real data

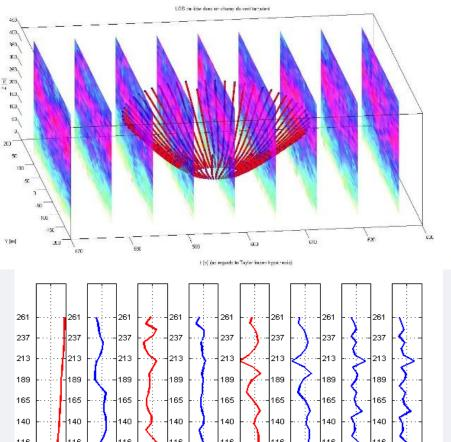
User can plot a lot of characteristic of the Lidar such as horizontal speed, vertical speed, wind direction, turbulence,... It can be plotted profile view or correlation view.

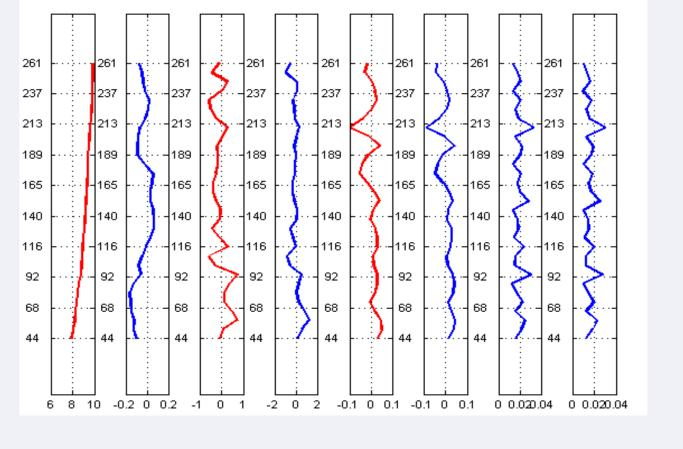
Estimation of lidar performance

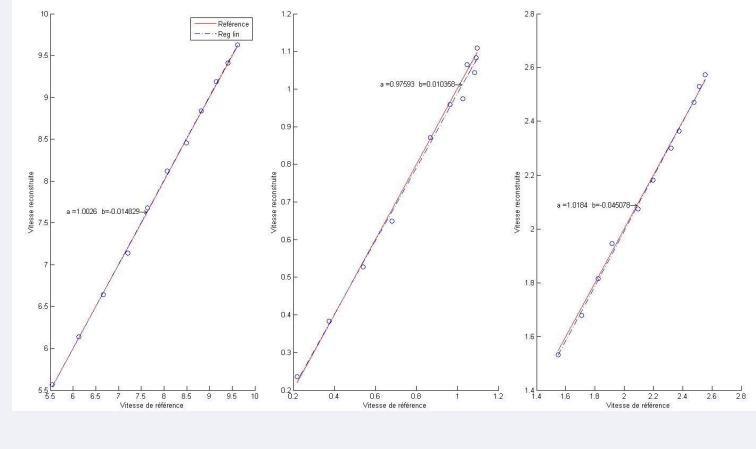
Lidar simulator model

Simulation of atmosphere is done by publicly available wind field simulator TurbSim. TurbSim model is a linear classic computer friendly model and permits to set a large bench of flow characteristic such as mean wind speed, turbulence IEC, shear, surface roughness and many others. Under some assumption including short time and space simulation, we can turn this field into 3D temporal field. Using Lidar geometry, Lidar simulator can acquire radial wind speed on line of sights (LOS) with the frequency and geometry user has defined in the wind field simulated. Then Simulid permits to modelize the carrer to noise ratio which combined to wind profile permits to get the estimated lidar wind speed measurement. Simulid includes an optical model of signal propagation and a model of acquisition to simulate signal spectra acquisition. Then cards Leosphere radial wind speed and wind field algorithms are applied to get the retrieved wind field. Finally we compare the real data to estimated data to get Lidar performance.







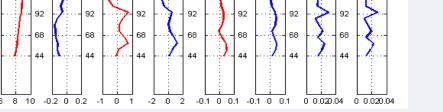


Profile view

Correlation view

Case study

For example we have studied the impact of turbulence on wind speed retrieval accuracy. We have plot a stable wind field with a turbulence indice of 5%, 10% and 20% for a standard lidar hardware and software configuration. This study has permitted to confirm that the more turbulent the less accurate and that we observe a good accuracy at focus lidar point.



Extract of Lidar Simulator



Wind speed accuracy

Conclusions

3,00%

≝2,00%

By simulating wind field corresponding to wind energy typical size, Lidar simulator permits the user to set any configuration of Lidar. New concept of remote sensing can then be tested by the simulator and proof of concept from existing Lidar can be done. First study have permited to have a better understanding of the link between turbulence intensity and error of measurement. Validation of the Lidar Simulator is ongoing by comparison between real Lidar data and a simulation of this Lidar in a wind field generating with mast data. Future version of Lidar Simulator will include large wind field with coherent event such as wake and mutil Lidar wind field measurement.

References

1. MACHTA M; CARIOU J.P., Valla M.; Simulid pulsed focused lidar simulation software, LEOSPHERE J Lundquist 2011



EWEA 2014, Barcelona, Spain: Europe's Premier Wind Energy Event

